


## GEOGRAPHY

Paper 1 INSERT 0460/12 October/November 2019

1 hour 45 minutes



## **READ THESE INSTRUCTIONS FIRST**

The Insert contains Figs. 2.1, 2.2 and 2.3 for Question 2, and Figs. 3.1 and 3.2 for Question 3.

The Insert is **not** required by the Examiner.

This syllabus is regulated for use in England, Wales and Northern Ireland as a Cambridge International Level 1/Level 2 Certificate.

This document consists of 6 printed pages and 2 blank pages.

DC (NF/TP) 164092/2 © UCLES 2019 Cambridge Assessment

[Turn over





2


© UCLES 2019

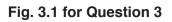
0460/12/INSERT/O/N/19

## Fig. 2.2 for Question 2



3





5





Fig. 3.2 for Question 3

https://xtremepape.rs/

## **BLANK PAGE**

7

**BLANK PAGE** 

Permission to reproduce items where third-party owned material protected by copyright is included has been sought and cleared where possible. Every reasonable effort has been made by the publisher (UCLES) to trace copyright holders, but if any items requiring clearance have unwittingly been included, the publisher will be pleased to make amends at the earliest possible opportunity.

To avoid the issue of disclosure of answer-related information to candidates, all copyright acknowledgements are reproduced online in the Cambridge Assessment International Education Copyright Acknowledgements Booklet. This is produced for each series of examinations and is freely available to download at www.cambridgeinternational.org after the live examination series.

Cambridge Assessment International Education is part of the Cambridge Assessment Group. Cambridge Assessment is the brand name of the University of Cambridge Local Examinations Syndicate (UCLES), which itself is a department of the University of Cambridge.

© UCLES 2019

0460/12/INSERT/O/N/19